# BIKE RACK BEAUTIFICATION PROJECT

Sonoma County Transit



April 2022

This document includes preliminary staff recommendations for bike rack installation.

Location	Landmark	Routes	
HWY 12/ Thompson Ave	Park and Ride lot/AC.	30, 32, 34	
	Beacon Gas		

#### **Recommendation:**

Highly Suggest installation

#### **Approval needed:**

This park and ride is operated by Sonoma County Transit. No external approval required.

#### **Projected work required:**

Would require installation of small concrete pad along red circles. If the slope in the bark causes installation issues, may install on existing sidewalk (blue rectangle).

#### **Notes:**

Due to the slope closest to the bus stop, the recommendation is for the rack to be installed approximately 53 feet east of the bus stop. There are also destinations nearby that would benefit from the additional bike parking (ice cream shop).





**Bus stop** <u>#322</u>

Location	Landmark	Routes
HWY 12/ Siesta Way	Siesta Plaza/Ac. Beacon Gas	30, 32, 38

#### **Recommendation:**

Highly Suggest installation

#### Approval needed:

This may require Caltrans approval

#### Projected work required:

Install only

#### **Notes:**

The bike rack would be installed on the 3-foot wide strip running adjacent to the simme seat. Due to the asphalt it would need to be along the concrete space available. This would allow for 3 parked bikes and ADA accessibility.



Location	Landmark	Routes
Verano Ave/Main Street	Maxwell Farm Regional Park	30, 32, 34

#### **Recommendation:**

Highly Suggest installation

### **Approval needed:**


\_

### **Projected work required:**

Install only

#### **Notes:**

The bike rack would be installed on the 6 foot by 4 foot space available adjacent to the shelter.



#### **Bus stop <u>#290</u>**

(google image not up to date)

Location	Landmark	Routes
Verano Ave/West of Main St	Intersection/FAHA	30, 34, 38

#### **Recommendation:**

Highly Suggest installation

# **Approval needed:**

\_

# **Projected work required:**

Install only

#### **Notes:**

Installation at 6 foot by 4-foot pad to the right of the shelter



Location	Landmark	Routes
HWY 12/ Encinas	Ac. Brookside Mobile Manor	30

#### **Recommendation:**

Suggest installation

#### **Approval needed:**

This may require Caltrans approval

# Projected work required:

Install only

#### **Notes:**

Installation adjacent to the bench. SCT also plans on replacing the existing bench.



JECT | Sonoma County Transit

Location	Landmark	Routes
HWY 12/ Encinas	Brookside Mobile Manor	30, 32

#### **Recommendation:**

Suggest installation

#### **Approval needed:**

This may require Caltrans approval or property owner

### Projected work required:

A small pad will need to be poured next to the existing bus pole.

**Notes:** There is a slope that may require additional work.



Location	Landmark	Routes
HWY 12/ Verano	McDonald's	30, 34

#### **Recommendation:**

Suggest installation

#### **Approval needed:**

This may require Caltrans approval and/or McDonald's

#### **Projected work required:**

Would need input from McDonald's regarding placement, but could be located to the rear of existing Simme seat.

**Notes:** The current Simme seat will need to be relocated, adjacent to the light standard due to ADA requirements.



Location	Landmark	Routes
Railroad Ave./Cherry Ave	@stop sign	32, 34

#### **Recommendation:**

Suggest installation

#### **Approval needed:**

This may require Caltrans approval and/or property owners.

## Projected work required:

A small pad would need to be poured on current landscaping.

Notes: -



Location	Landmark	Routes
Verano Ave/Willow	@intersection/Ac from	30, 34
	Willow St	

#### **Recommendation:**

Suggest installation

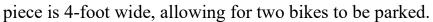
#### **Approval needed:**

This may require Caltrans approval and/or property owners.

#### Projected work required:

A small pad would need to be poured on current landscaping.

Notes: A Simme seat would be installed in addition to the bike rack. Landscaped





BIKE RACK BEAUTIFICATION PROJECT | Sonoma County Transit

Location	Landmark	Routes
Verano Ave/Willow	East of intersection by cul-de-	30, 32, 34
	sac sign	

#### **Recommendation:**

Suggest installation

#### **Approval needed:**

This may require Caltrans approval and/or property owners.

#### **Projected work required:**

A small pad would need to be poured on current landscaping.

**Notes:** A Simme seat would be installed in addition to the bike rack. Landscaped piece is at a slope and additional work may be necessary.



Location	Landmark	Routes
Agua Caliente/Lake Street	Along Sonoma Village	32, 34
	Apartments	

#### **Recommendation:**


Possible installation

#### **Approval needed:**

This may require approval by property owners.

#### **Projected work required:**

A small pad would need to be poured on current landscaping. Note: due to the slope a retaining wall may be needed and there are potential irrigation issues. **Notes:** A Simme seat would be installed in addition to the bike rack. Landscaped piece is at a slope (3-feet of flat prior to slope) and additional work may be necessary.



Location	Landmark	Routes
HWY 12/Mountain Ave	Svc.	30, 32, 34

#### **Recommendation:**

Suggest installation

#### **Approval needed:**

This may require approval by Caltrans

### **Projected work required:**

-

**Notes:** Installation at rear of the sidewalk would allow for 4-feet of sidewalk and 2-feet for bike. That would allow for one bike to be parked on the sidewalk and one to be parked in the landscaped area.



# **Bus stop <u>#282</u>**

Location	Landmark	Routes
HWY 12/ Lichtenberg Ave	East of Sonoma Auto Svc.	30, 32, 34

#### **Recommendation:**

Suggest installation

#### **Approval needed:**

This may require approval by Caltrans

#### Projected work required:

A small pad would need to be poured on the landscaping.

**Notes:** Installation at rear of the sidewalk in the landscaping to allow for ADA accessibility.



Location	Landmark	Routes
HWY 12/ Boyes Blvd	Ac. Boyes Hot Springs Post	30, 32, 34
	Office	

#### **Recommendation:**

Suggest installation

#### **Approval needed:**

This may require approval by owner of lot.

#### Projected work required:

A small pad would need to be poured into the landscaping.

**Notes:** The pad could be poured at the rear of the shelter of near the adjacent fence which would allow for one bike to be parked.



Location	Landmark	Routes
Verano Ave/Bay Street	North of El Verano P.O.	30, 32, 34, 38

#### **Recommendation:**

Possible installation

#### **Approval needed:**

Approval required by owner of lot.

#### Projected work required:

A small pad would need to be poured into the landscaping of a residential home. **Notes:** The pad could be poured at the rear of the bus stop and include a Simme seat.



Location	Landmark	Routes
HWY 12/ Verano	Vineyard Shopping Ctr/Pals	30, 32, 38
	Grill	

#### **Recommendation:**

Possible installation

#### **Approval needed:**

Approval required by owner of shopping center

#### **Projected work required:**

A small pad would need to be poured into the landscaping and possibly a retaining wall due to the slope.

**Notes:** If we proceed we should have the easement include space for the bench to allow adequate access to sidewalk.




# Bus Stops that are not viable candidates for bike rack installation.

Many of these location have issues related to ADA accessibility and do not support installation.

Location	Landmark	Routes
HWY 12/Marin Ave	Cannon School of Music	30, 32

#### **Notes:**


Due to the retaining wall, space is limited and installation would block ADA accessibility.



Location	Landmark	Routes
HWY 12/ Hawthorne Ave	East of BBQ	30
	Smokehouse/AC. West	
	Handmade burgers	

### **Notes:**

Installation would impede ADA accessibility.




# **Bus stop <u>#286</u>**

Location	Landmark	Routes
HWY 12/ Siesta Way	Beacon Gasoline/Ac. Fiesta	30
	Plaza	

#### **Notes:**

Could only be installed if on the gas station property and would potentially cause a hazard to cars entering and exiting the station.



# **Bus stop <u>#326</u>**

Location	Landmark	Routes
HWY 12/Mountain Ave	AC. La Morenita Market 2-	30, 32, 34
	turnout	

# **Notes:**

Bike rack installation would impeded ADA accessibility.



# **Bus stop <u>#279</u>**

Location	Landmark	Routes
Agua Caliente/Hwy 12	Across from Fire-Station	30, 34

# **Notes:**

Bike rack installation would require a retaining wall be put in by property owners.



# **Bus stop <u>#293</u>**

Location	Landmark	Routes
Grove St/Bay Street	E. of Bay St Turnout	30, 32, 34

#### **Notes:**

No sidewalk available for installation. This is a gravel space in front a residence. However, SCT is considering installing a Simme seat.




**Bus stop #317.1** 

Location	Landmark	Routes
Railroad/Craig Ave	Craig Ave Baptist Church	34

#### **Notes:**

The surroundings do not represent a need for a bike rack and space is not available to ensure ADA accessibility. The church could provide easement on property for bike rack.




Location	Landmark	Routes
Railroad/Craig Ave	@stop sign	32, 34

#### **Notes:**

#### **Not Viable**

The surroundings do not represent a need for a bike rack and space is not available to ensure ADA accessibility. Although there is room near crosswalk it would impede access to the slope.



# **Bus stop #317.2**

Location	Landmark	Routes
Railroad Ave./Cherry Ave	@intersection	34

### **Notes:**

There are no sidewalks for installation. Area does not support the need for a bike rack.



# **Bus stop <u>#289</u>**

Location	Landmark	Routes
HWY 12/ Main Street	AC. Maxwell Farms Regional	30, 34
	Park/W. of McDonalds	

# **Notes:**

This stop is located in a bike lane and pedestrian foot path.



Location	Landmark	Routes
Agua Caliente/Lake Street	By Spring Creek Apartments	30, 32, 34

#### **Notes:**

Location does not have enough sidewalk space to accommodate. Possible with easement into landscaped area but would have to be to the right of the footpath. 60 inches of sidewalk giving




Bus stop #278
(google map image out of date)

Location	Landmark	Routes
Agua Caliente/Lake Street	At Speed limit sign	30, 34
8		,

#### **Notes:**

Sidewalk space will not accommodate ADA standards. Due to tree roots, pad could not be placed in the dirt.



Bus stop #280 (google map image out of date)

Location	Landmark	Routes
HWY 12/Marin Ave	East of Marin Ave & Sonoma	30
	Teen Svc.	

#### **Notes:**

#### **Not Viable**

Bike racks would impede ADA accessibility and utility boxes would not allow for any additional amenities at this stop.




# **Bus stop <u>#325</u>**

Location	Landmark	Routes
HWY 12/ Lichtenberg Ave	East of Sonoma Auto Svc.	30, 32, 34

# **Notes:**

Not enough distance between retaining wall and curb for ADA access.



# **Bus stop <u>#283</u>**

Location	Landmark	Routes
HWY 12/ Boyes Blvd	Sonoma Mission Inn/W. of	30
-	BHS USPS	

# **Notes:**

Not enough distance between retaining wall and curb for ADA access.

